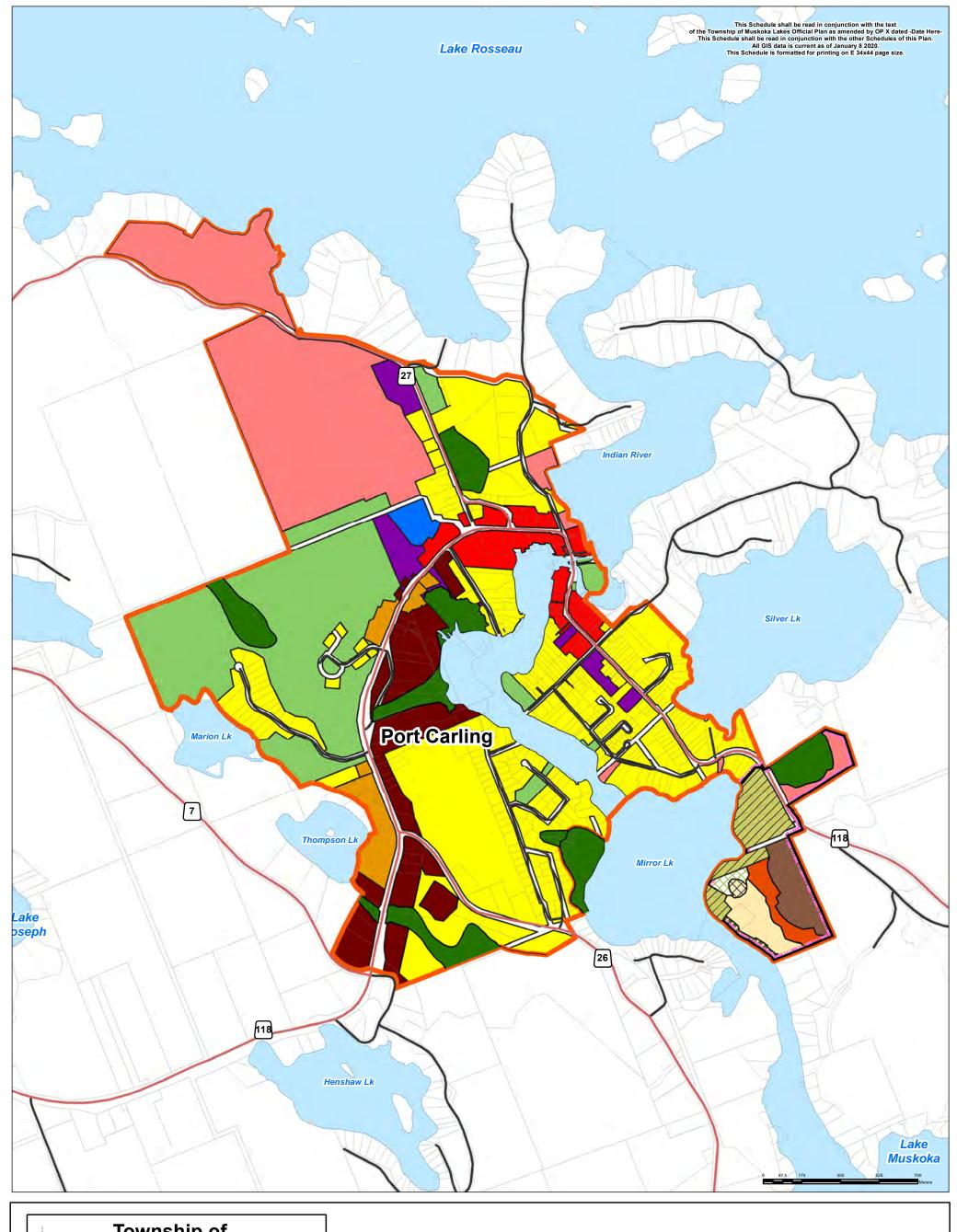




Produced by the District of Muskoka under licence from Ontario Ministry of Natural Resources and Forestry, Copyright © Queens Printer 2021. Includes material © 2021 of the Queen's Printer for Ontario. All rights reserved. The information contained herein may be erroneous, inaccurate or misleading. The parties compiling and/or disclosing the information make no warranties whatsoever as to the accuracy of any or all of the information contained herein. Any party relying on this information does so at their own risk and shall not, under any circumstances, make any claim against anyone on the grounds that the information was erroneous, inaccurate or misleading. This road network information has been generated or adapted from Ontario Road Network Database, a database built from source data provided by the Municipalities

of Ontario to the Government of Ontario under licence. The Ontario Road Network Database is the property of the Government of Ontario and is used under licence from the Government of Ontario.

This Schedule is formatted for printing on E 34x44 page size.





Schedule B1: Port Carling Land Use

Legend - Land Use Designations



Institutional



Resort Commercial

Core Commercial

Residential (South-East Mirror Lake)

Environmental Protection Area

Legend - General

Settlement Area
Parcel Fabric
Lake (>=8ha)
District Roads

Township Roads

Legend – Port Carling Expansion Area Land Uses

Knoll Area

High Density Residential
Open Space

Medium Density Residential

Shoreline Open Space

Low Density Residential

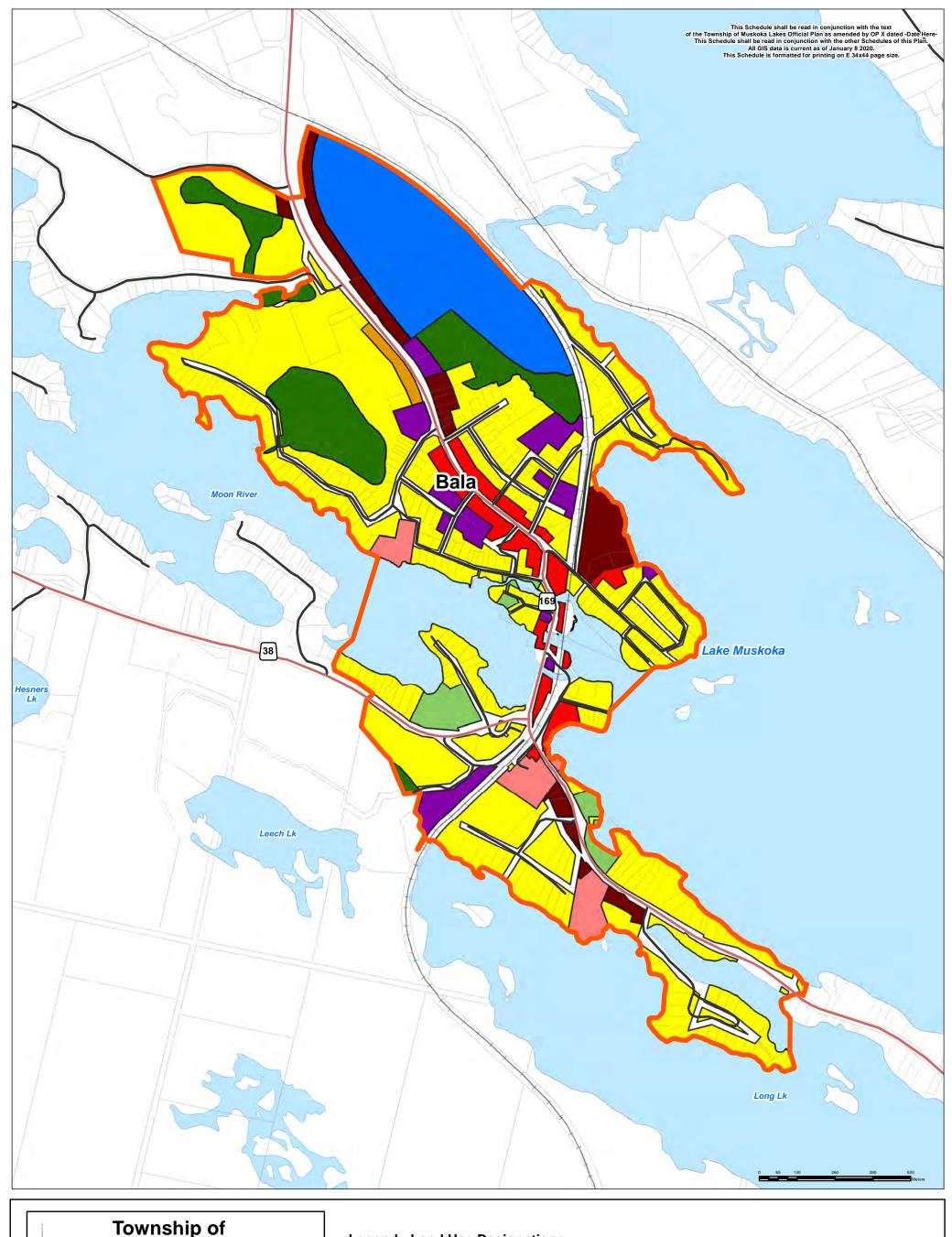
Produced by the District of Muskoka under licence from Ontario Ministry of Natural Resources and Forestry, Copyright © Queens Printer 20

e information contained herein may be erroneous, inaccurate or misleading, e parties compiling and/or disclosing the information make no warranties

ny party relying on this information does so at their own risk and shall not, ider any circumstances, make any claim against anyone on the grounds at the information was exposure in accurate or mislearful.

This road network information has been generated or adapted from Ontario Road

The Ontario Road Network Database is the property of the Government of Ontario





Schedule B2: Bala Land Use

Legend - Land Use Designations

Mixed Use
Urban Residential

Open Space
Institutional

Resort Commercial
Core Commercial
Highway Commercial
Industrial

Environmental Protection Area



District RoadsTownship Roads

Produced by the District of Muskoka under licence from Ontario Ministry of Natural Resources and Forestry, Copyright © Queens Printer 20 Includes material © 2021 of the Queen's Printer for Ontario. All rights reserved.

The information contained herein may be erroneous, inaccurate or misleadin The parties compiling and/or disclosing the information make no warranties

whatspeever as to the accuracy or any or all or the information contained nere.

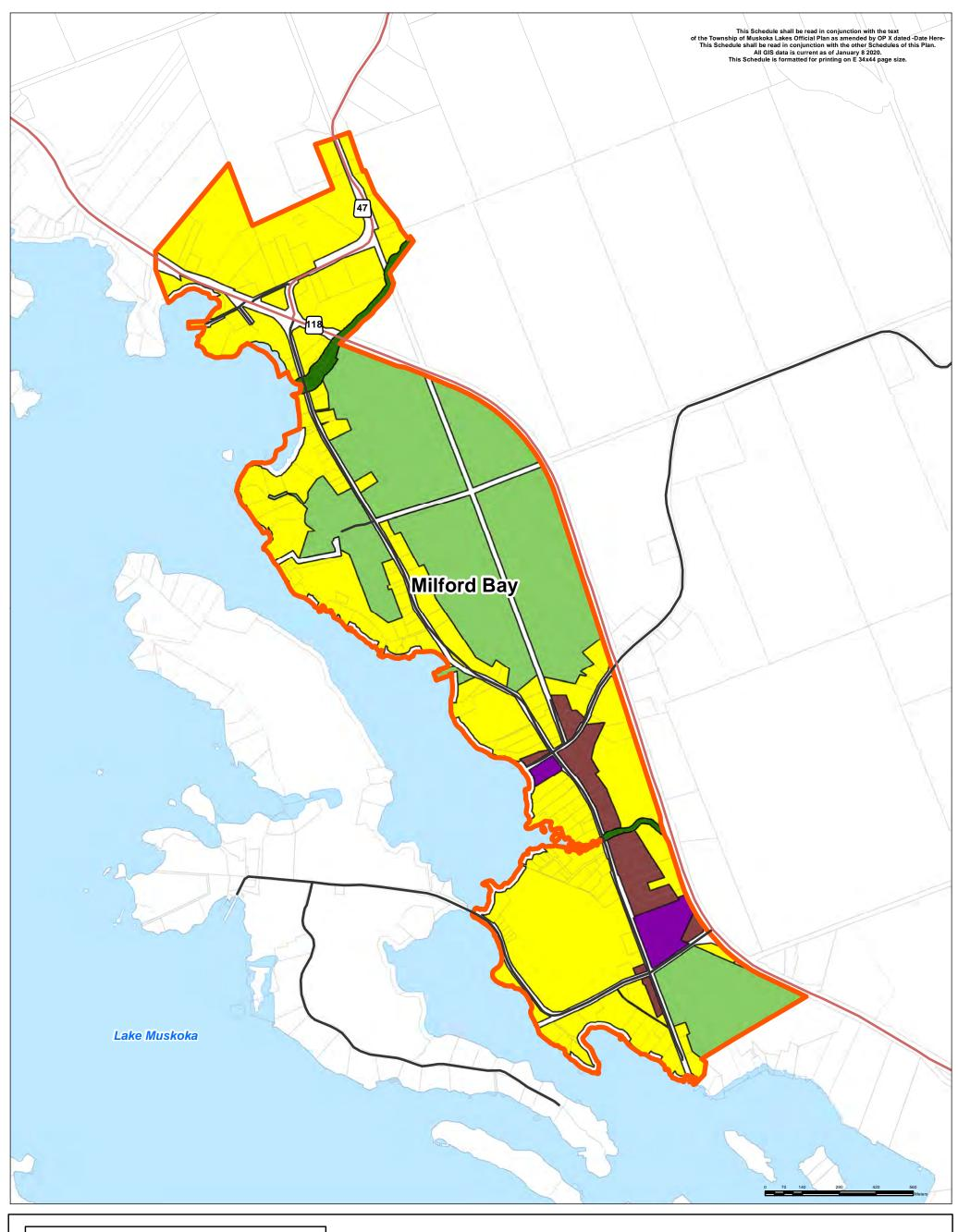
Any party relying on this information does so at their own risk and shall not, under any circumstances, make any claim against anyone on the grounds that the information was erroneous, inaccurate or misleading.

under any circumstances, make any cent against anyone of the grounds that the information was erroneous, inaccurate or misleading.

This road network information has been generated or adapted from Ontario Road Network Database, a database built from Source data provided by the Municipalities of Ontario to the Government of Ontario under Icenere.

of Ontario to the Government of Ontario under licence.

The Ontario Road Network Database is the property of the Government of Ontario and is used under licence from the Government of Ontario.







Community Residential Community Open Space Community Core

Community Institutional

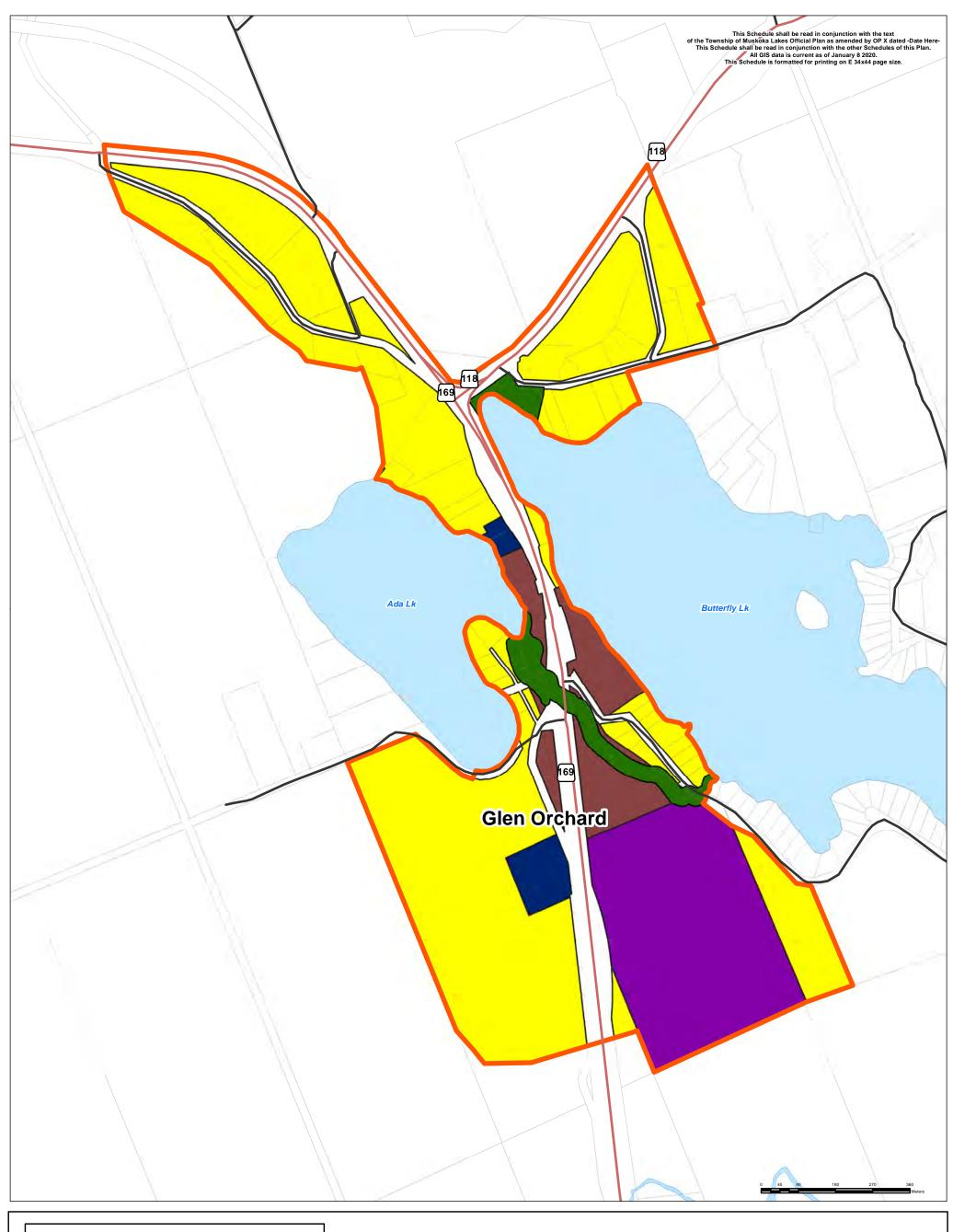
Environmental Protection Area



This road network information has been generated or adapted from Ontario Road Network Database, a database built from source data provided by the Municipalities of Ontario to the Government of Ontario under licence.

The Ontario Road Network Database is the property of the Government of Ontario and is used under licence from the Government of Ontario.

Schedule C3: Milford Bay Land Use





Legend - Land Use Designations

Community Residential Community Employment Environmental Protection Area Community Institutional Community Core

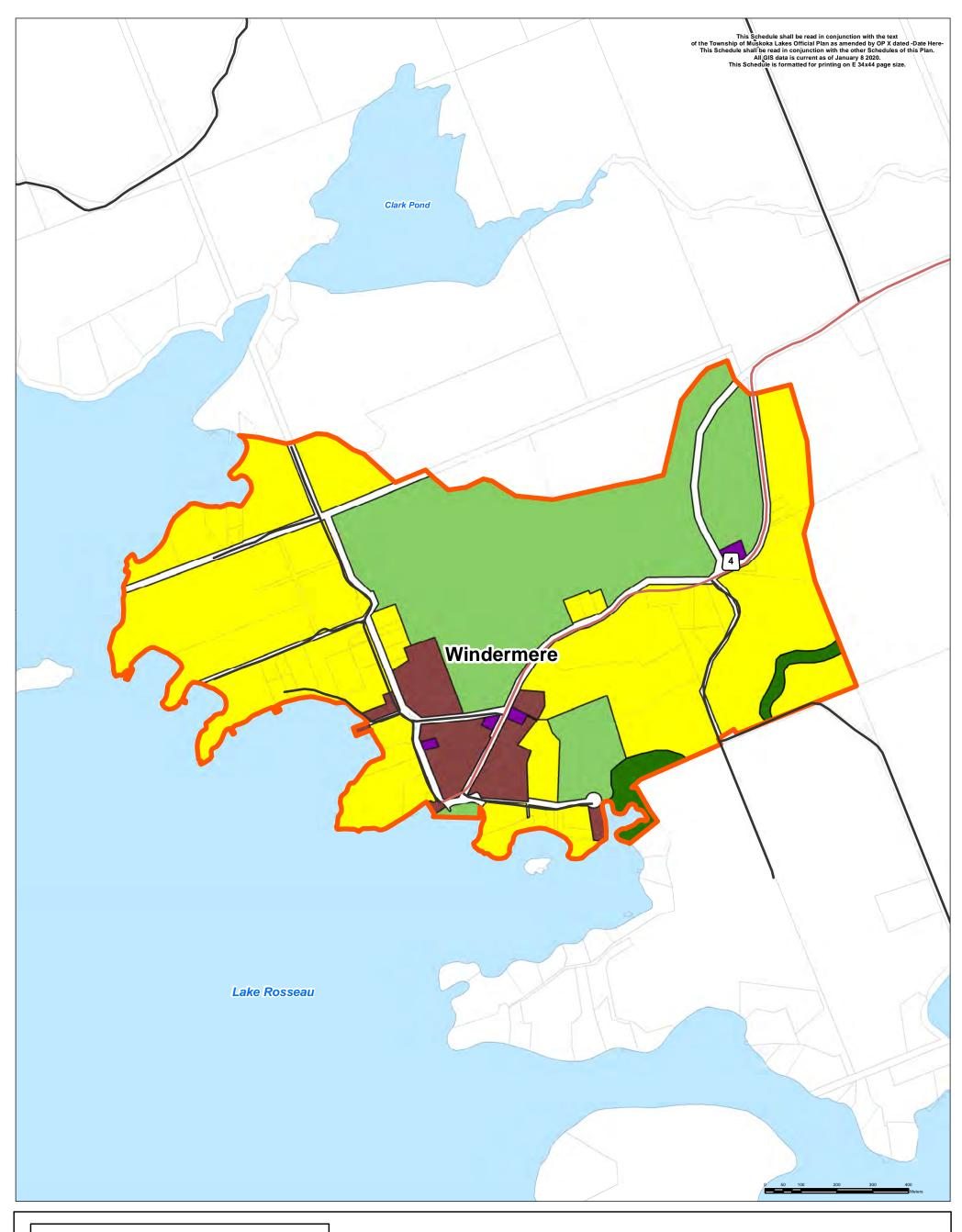
> Legend - General Settlement Area Parcel Fabric **Solution** Lake (>=8ha) District Roads Township Roads

The information contained herein may be erroneous, inaccurate or misleading. The parties compiling and/or disclosing the information make no warranties whatsoever as to the accuracy of any or all of the information contained herein.

This road network information has been generated or adapted from Ontario Road Network Database, a database built from source data provided by the Municipalities of Ontario to the Government of Ontario under licence.

The Ontario Road Network Database is the property of the Government of Ontario and is used under licence from the Government of Ontario.

Schedule C2: Glen Orchard Land Use





Schedule C5: Windemere Land Use

Legend - Land Use Designations

Community Residential Community Open Space Community Core

Community Institutional

Environmental Protection Area

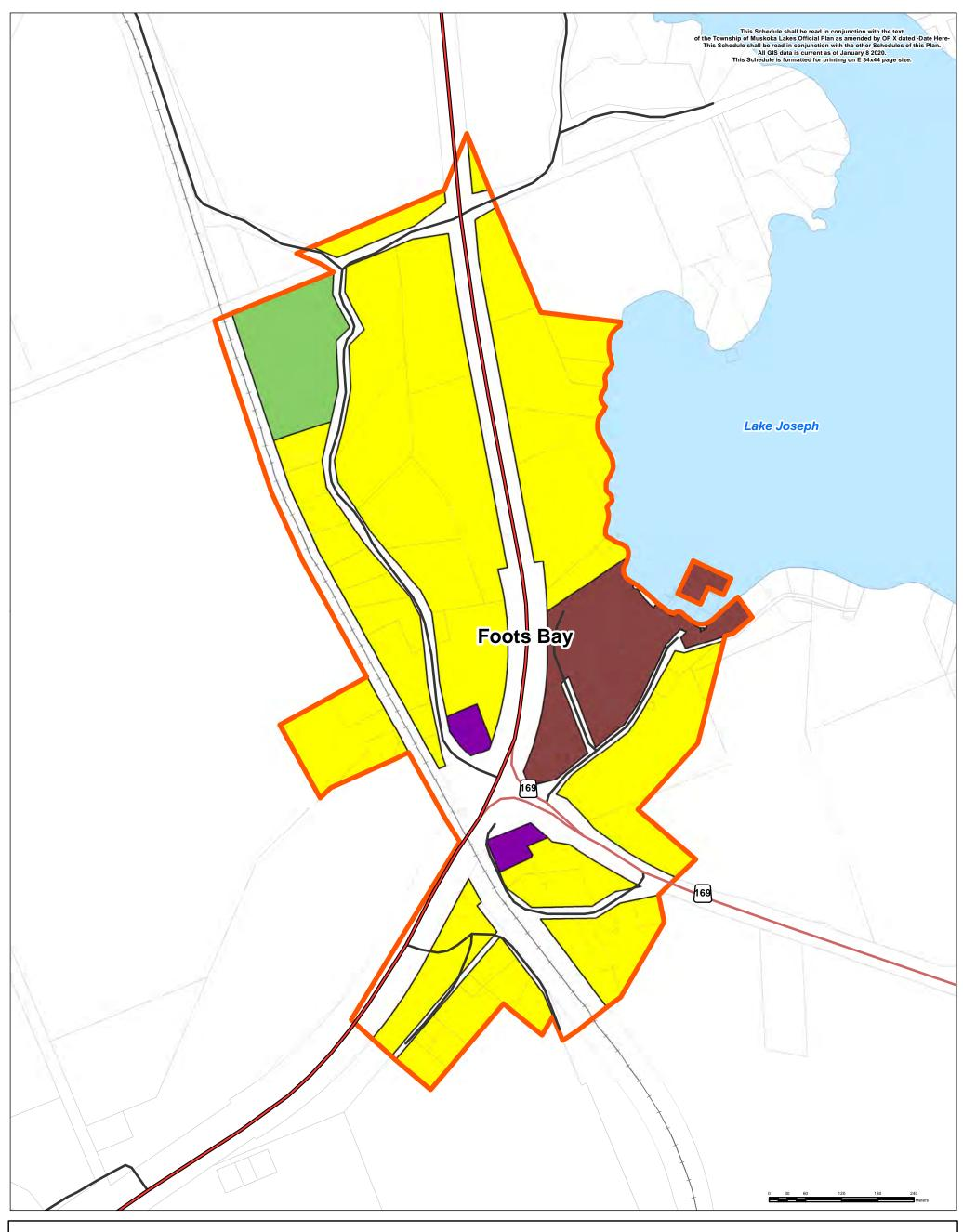


The information contained herein may be erroneous, inaccurate or misleading. The parties compiling and/or disclosing the information make no warranties whatsoever as to the accuracy of any or all of the information contained herein.

Any party relying on this information does so at their own risk and shall not, under any circumstances, make any claim against anyone on the grounds that the information was erroneous, inaccurate or misleading.

This road network information has been generated or adapted from Ontario Road Network Database, a database built from source data provided by the Municipalities of Ontario to the Government of Ontario under licence.

The Ontario Road Network Database is the property of the Government of Ontario and is used under licence from the Government of Ontario.





Schedule C1: Foots Bay Land Use

Legend - Land Use Designations

Community Residential Community Institutional Community Open Space Community Core



Produced by the District of Muskoka under licence from Ontario Ministry of Natural Resources and Forestry, Copyright © Queens Printer 2021 Includes material © 2021 of the Queen's Printer for Ontario. All rights reserved.

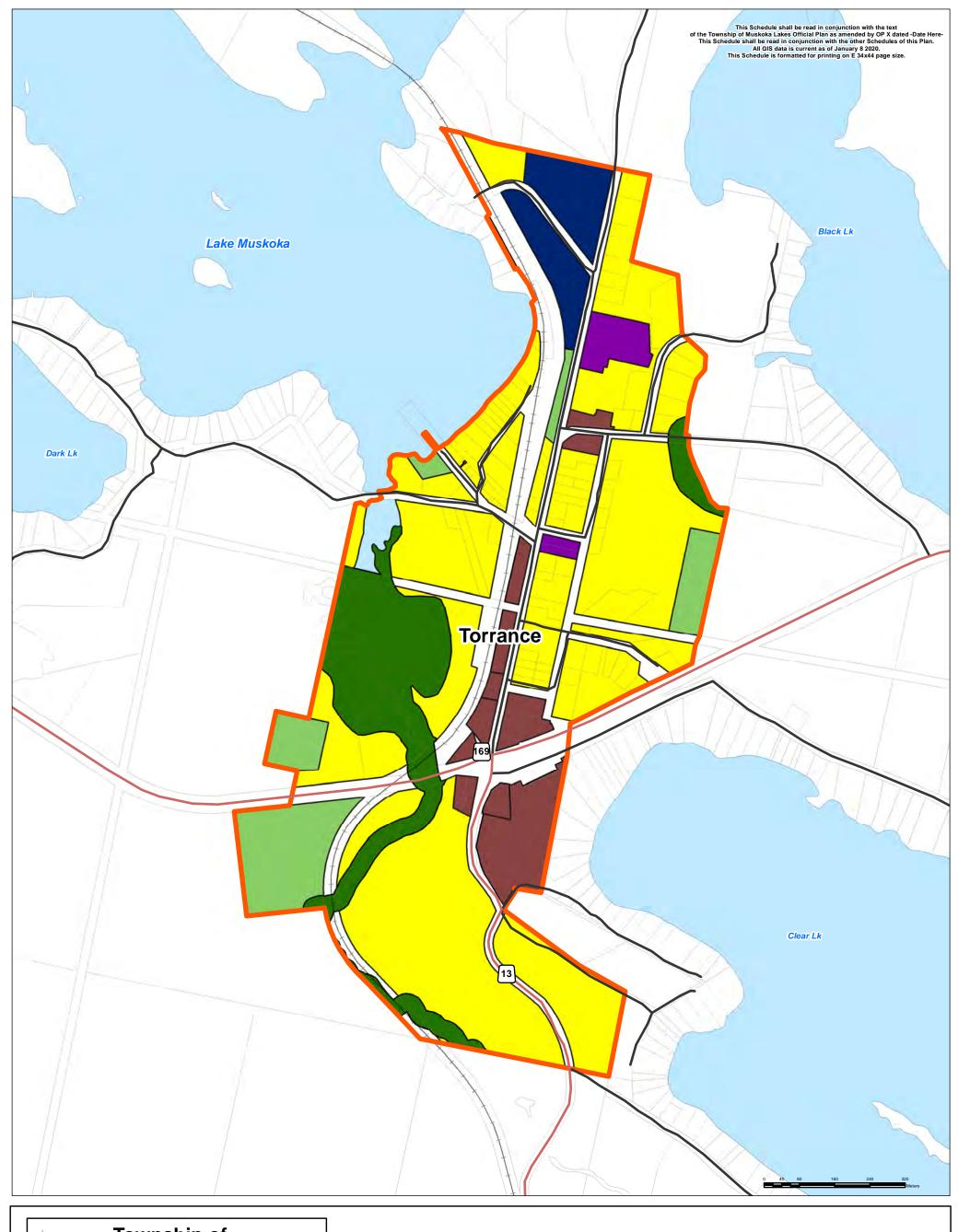
The information contained herein may be erroneous, inaccurate or misleading. The parties compiling and/or disclosing the information make no warranties whatsoever as to the accuracy of any or all of the information contained herein.

whatspeever as to the accuracy or any or all or the information contained nere.

Any party relying on this information does so at their own risk and shall not, under any circumstances, make any claim against anyone on the grounds that the information was erroneous, inaccurate or misleading.

This road network information has been generated or adapted from Ontario Road Network Database, a database built from source data provided by the Municipalities of Ontario to the Government of Ontario under licence.

The Ontario Road Network Database is the property of the Government of Ontario and is used under licence from the Government of Ontario.







Legend - Land Use Designations

Community Residential Community Open Space

Community Institutional

Community Employment Environmental Protection Area Community Core



The information contained herein may be erroneous, inaccurate or misleading. The parties compiling and/or disclosing the information make no warranties whatsoever as to the accuracy of any or all of the information contained herein.

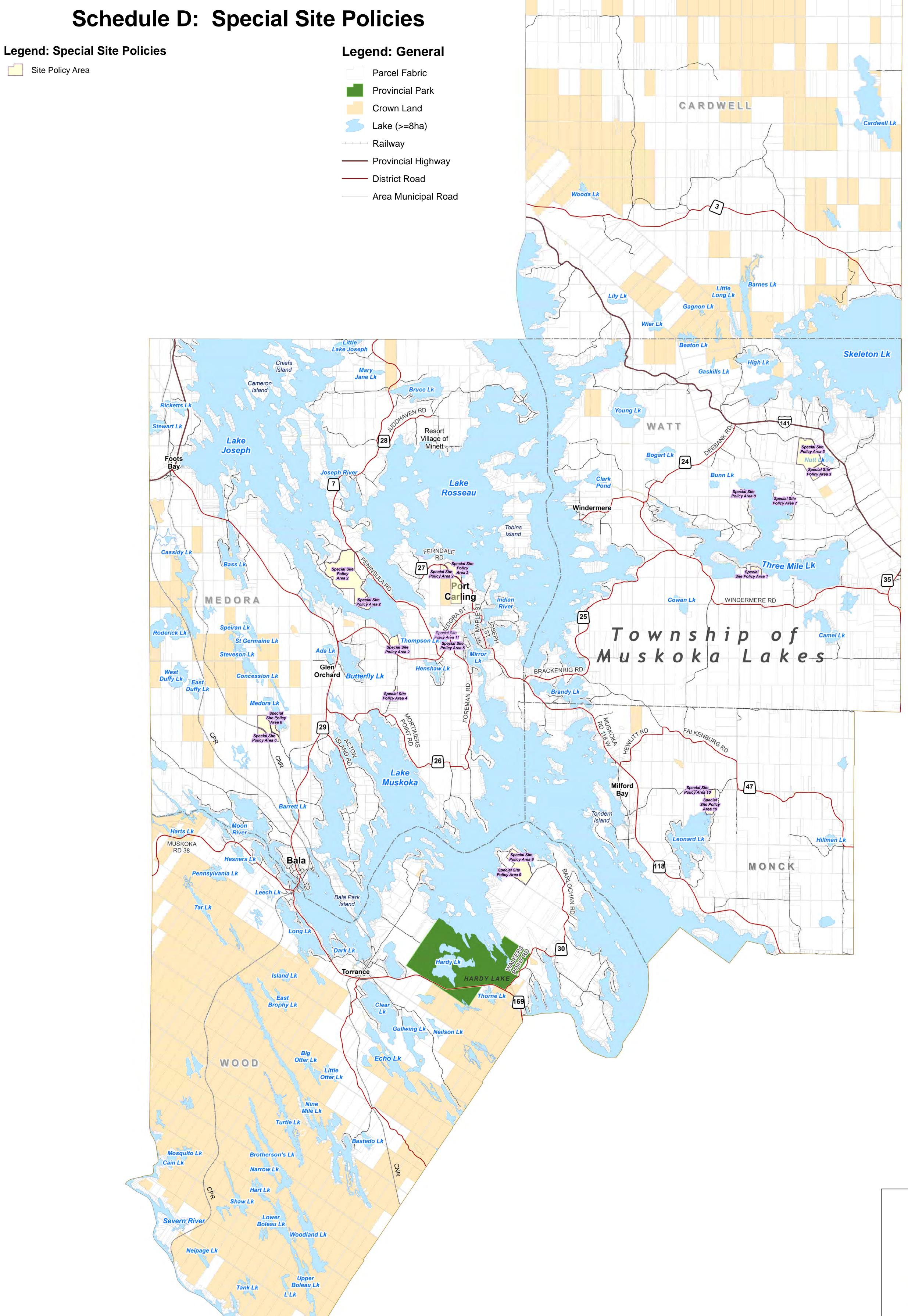
Any party relying on this information does so at their own risk and shall not, under any circumstances, make any claim against anyone on the grounds that the information was erroneous, inaccurate or misleading.

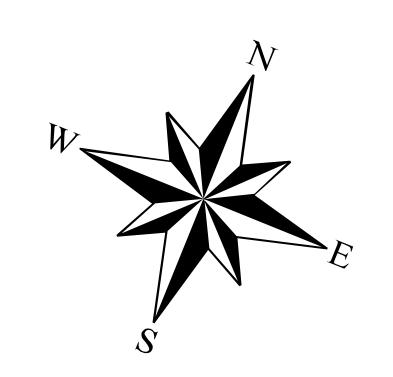
This road network information has been generated or adapted from Ontario Road Network Database, a database built from source data provided by the Municipalities of Ontario to the Government of Ontario under licence.

The Ontario Road Network Database is the property of the Government of Ontario and is used under licence from the Government of Ontario.

Township of Muskoka Lakes Official Plan

Site Policy Area







Produced by the District of Muskoka under licence from Ontario Ministry of Natural Resources and Forestry, Copyright © Queens Printer 2021. Includes material © 2021 of the Queen's Printer for Ontario. All rights reserved. The information contained herein may be erroneous, inaccurate or misleading. The parties compiling and/or disclosing the information make no warranties whatsoever as to the accuracy of any or all of the information contained herein. Any party relying on this information does so at their own risk and shall not, under any circumstances, make any claim against anyone on the grounds that the information was erroneous, inaccurate or misleading. This road network information has been generated or adapted from Ontario Road Network Database, a database built from source data provided by the Municipalities

This Schedule shall be read in conjunction with the text