



Produced by the District of Muskoka under licence from Ontario Ministry of Natural Resources and Forestry, Copyright © Queens Printer 2021. Includes material © 2021 of the Queen's Printer for Ontario. All rights reserved.

The information contained herein may be erroneous, inaccurate or misleading. The parties compiling and/or disclosing the information make no warranties whatsoever as to the accuracy of any or all of the information contained herein.

Any party relying on this information does so at their own risk and shall not, under any circumstances, make any claim against anyone on the grounds that the information was erroneous, inaccurate or misleading.

that the information was erroneous, inaccurate or misleading.

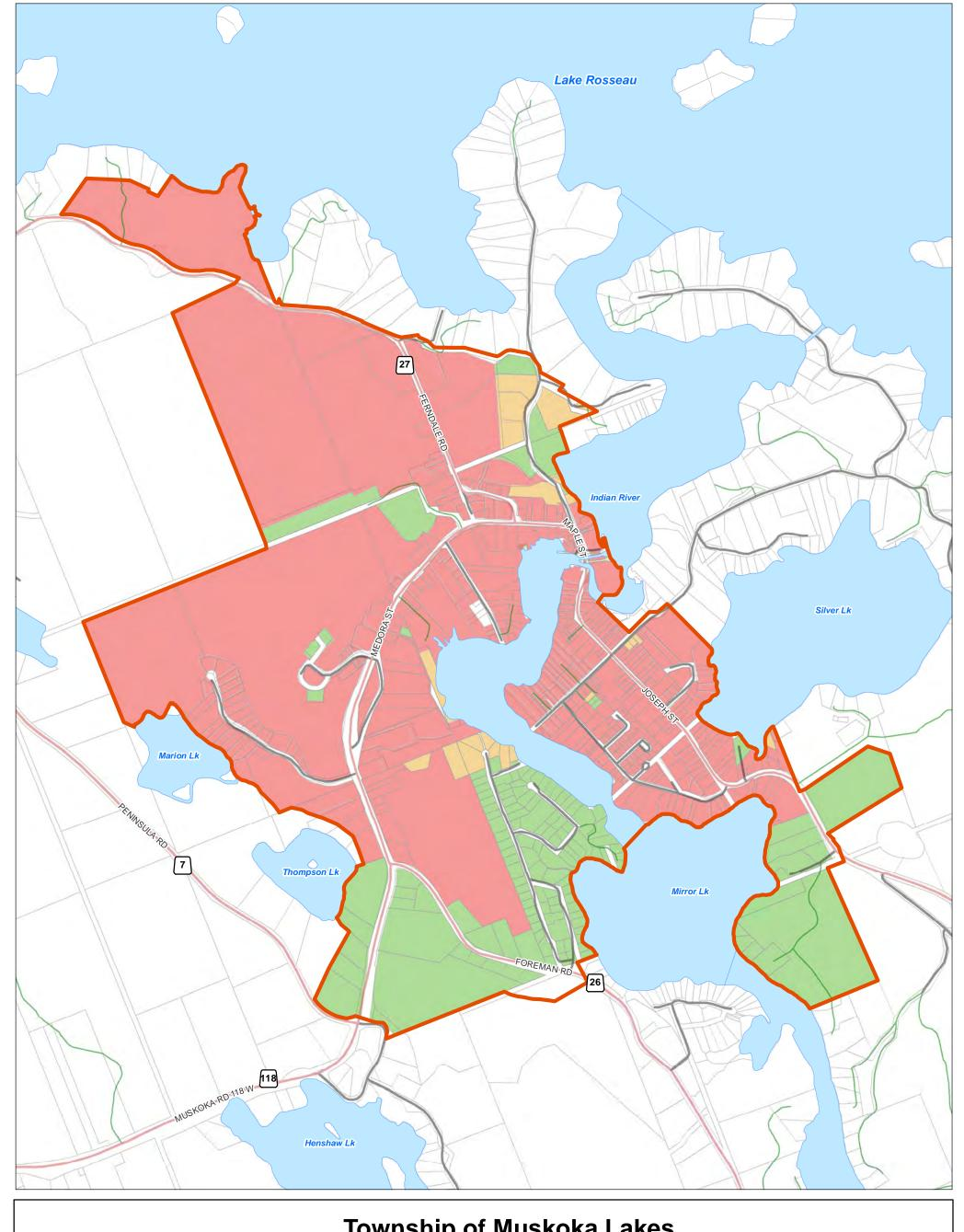
This road network information has been generated or adapted from Ontario Road Network Database, a database built from source data provided by the Municipalities of Ontario to the Government of Ontario under licence.

The Ontario Road Network Database is the property of the Government of Ontario and is used under licence from the Government of Ontario.

This Schedule shall be read in conjunction with the other Schedules of this Plan.

All GIS data is current as of January 8 2020.


This Schedule is formatted for printing on E 34x44 page size.

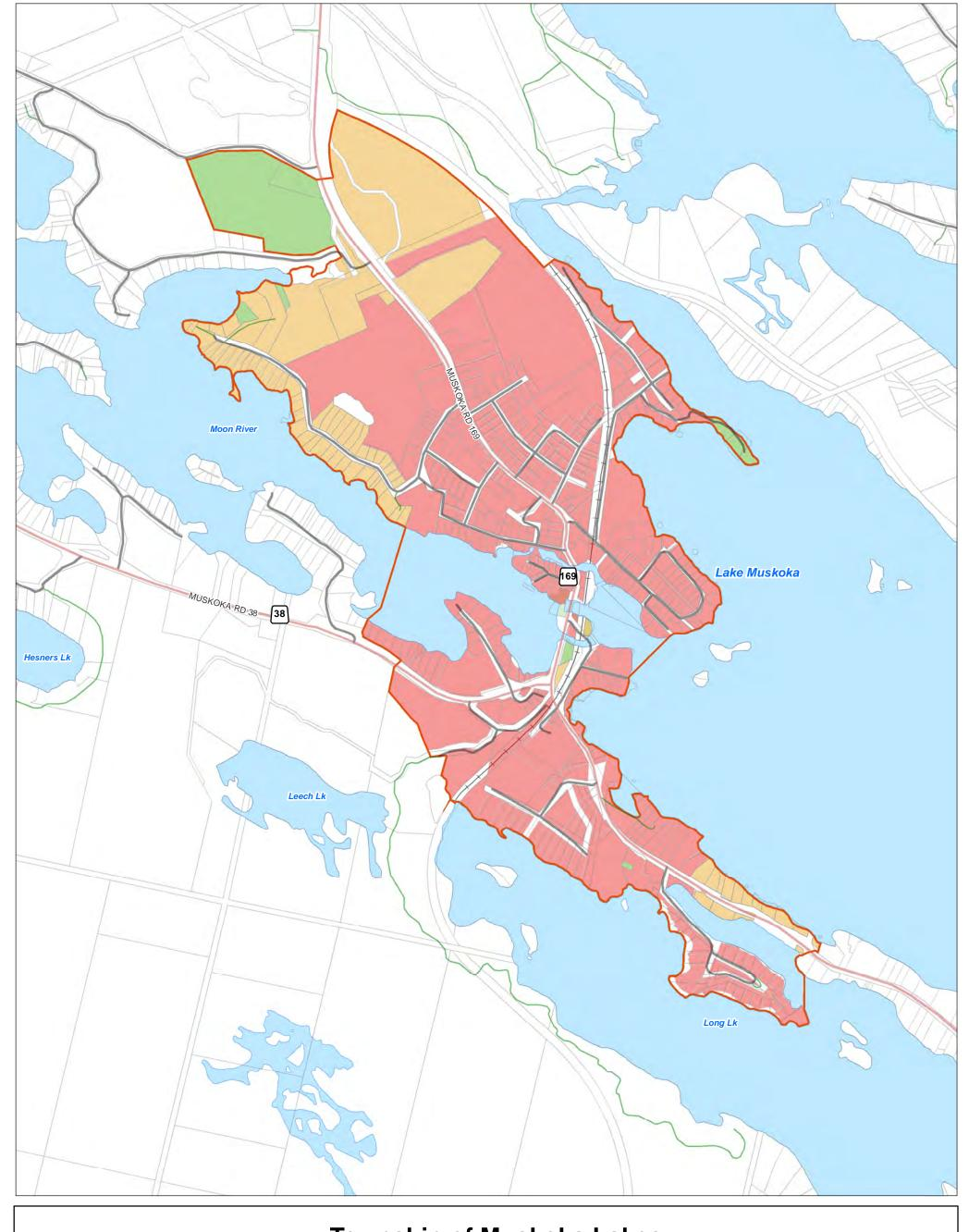





## Township of Muskoka Lakes Appendix B1: Port Carling Service Area Boundaries

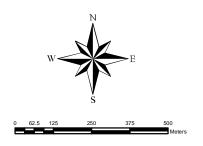





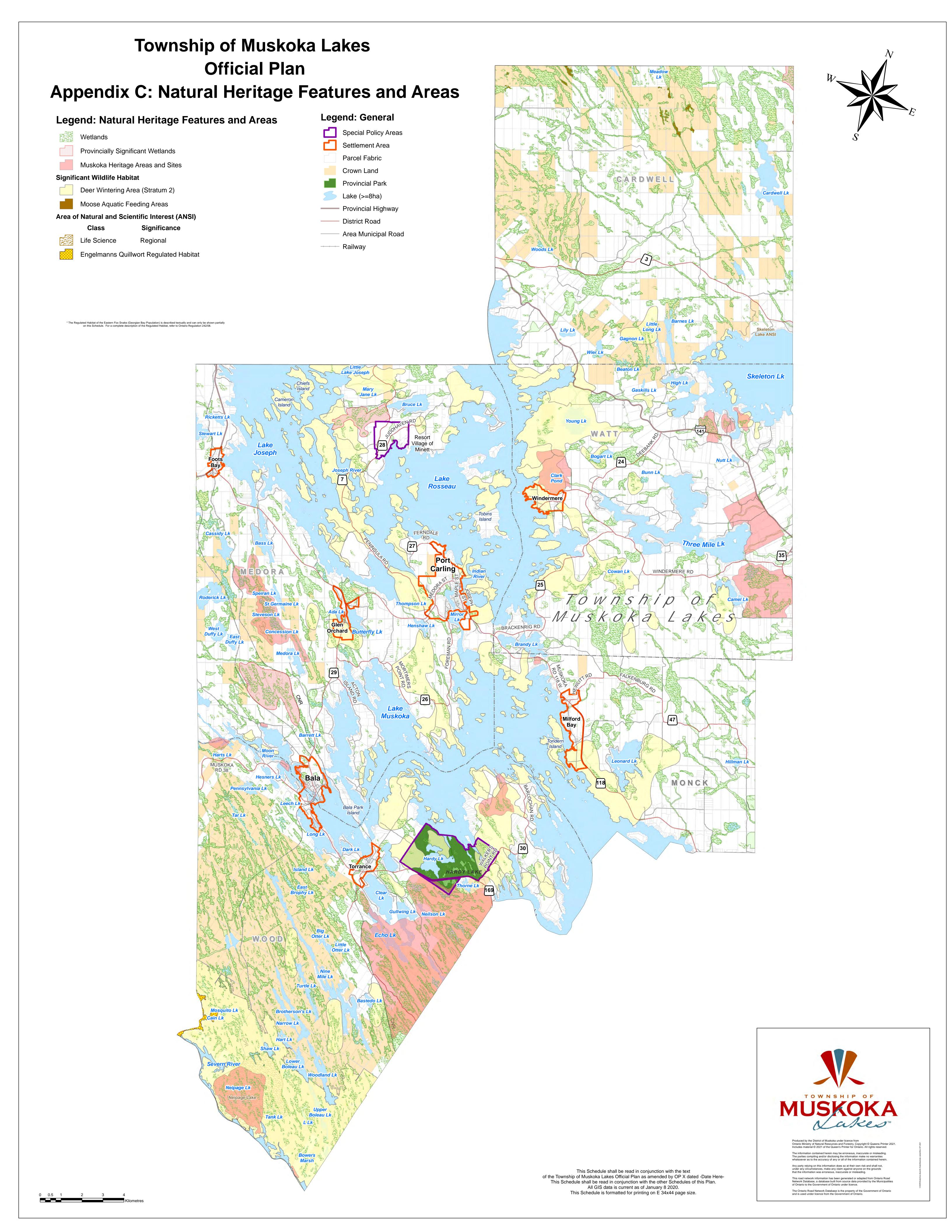


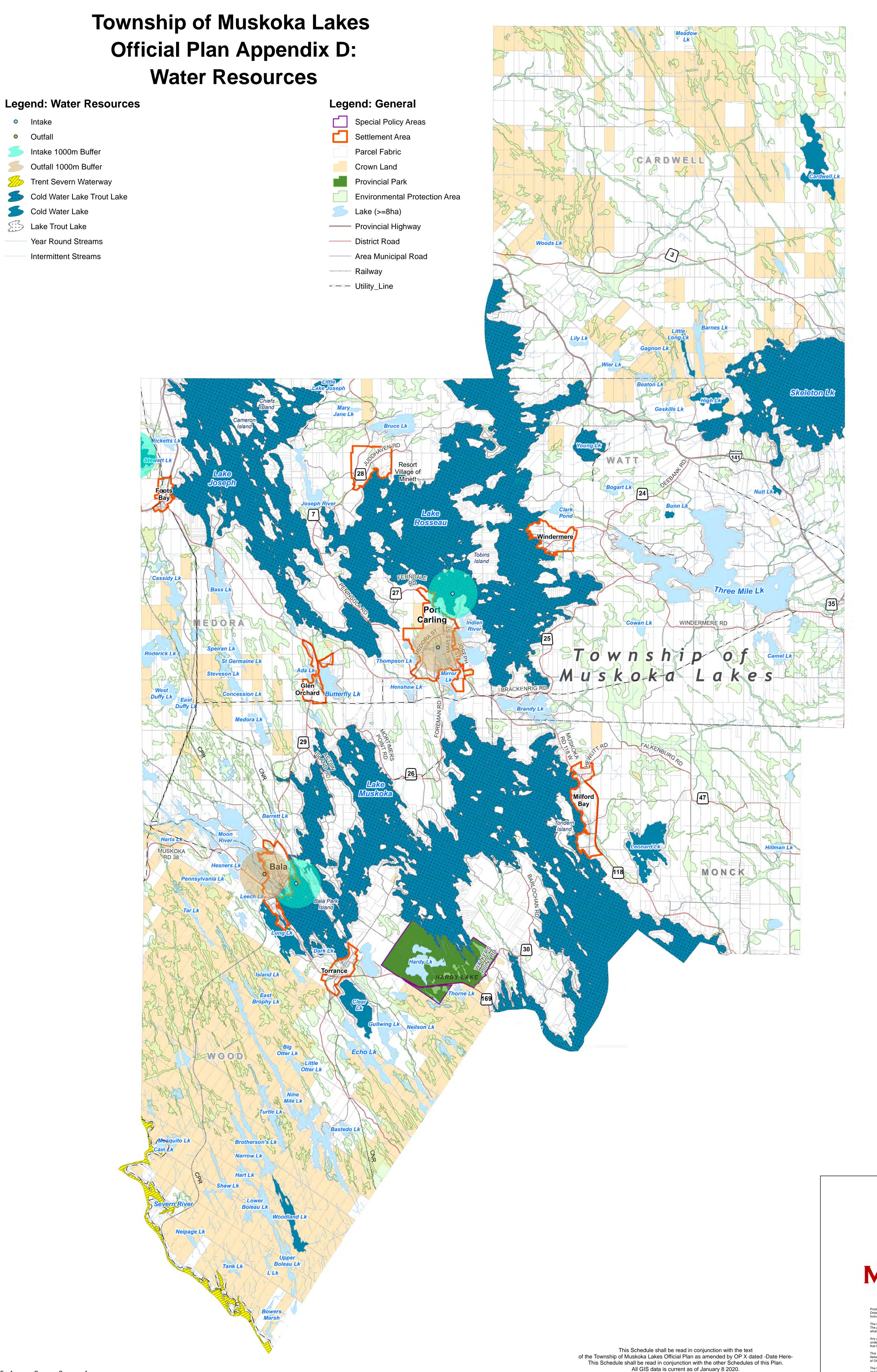



## Township of Muskoka Lakes Appendix B2 : Bala Service Area Boundaries













Produced by the District of Muskoka under licence from Ontario Ministry of Natural Resources and Forestry, Copyright © Queens Printer 2021. Includes material © 2021 of the Queen's Printer for Ontario. All rights reserved.

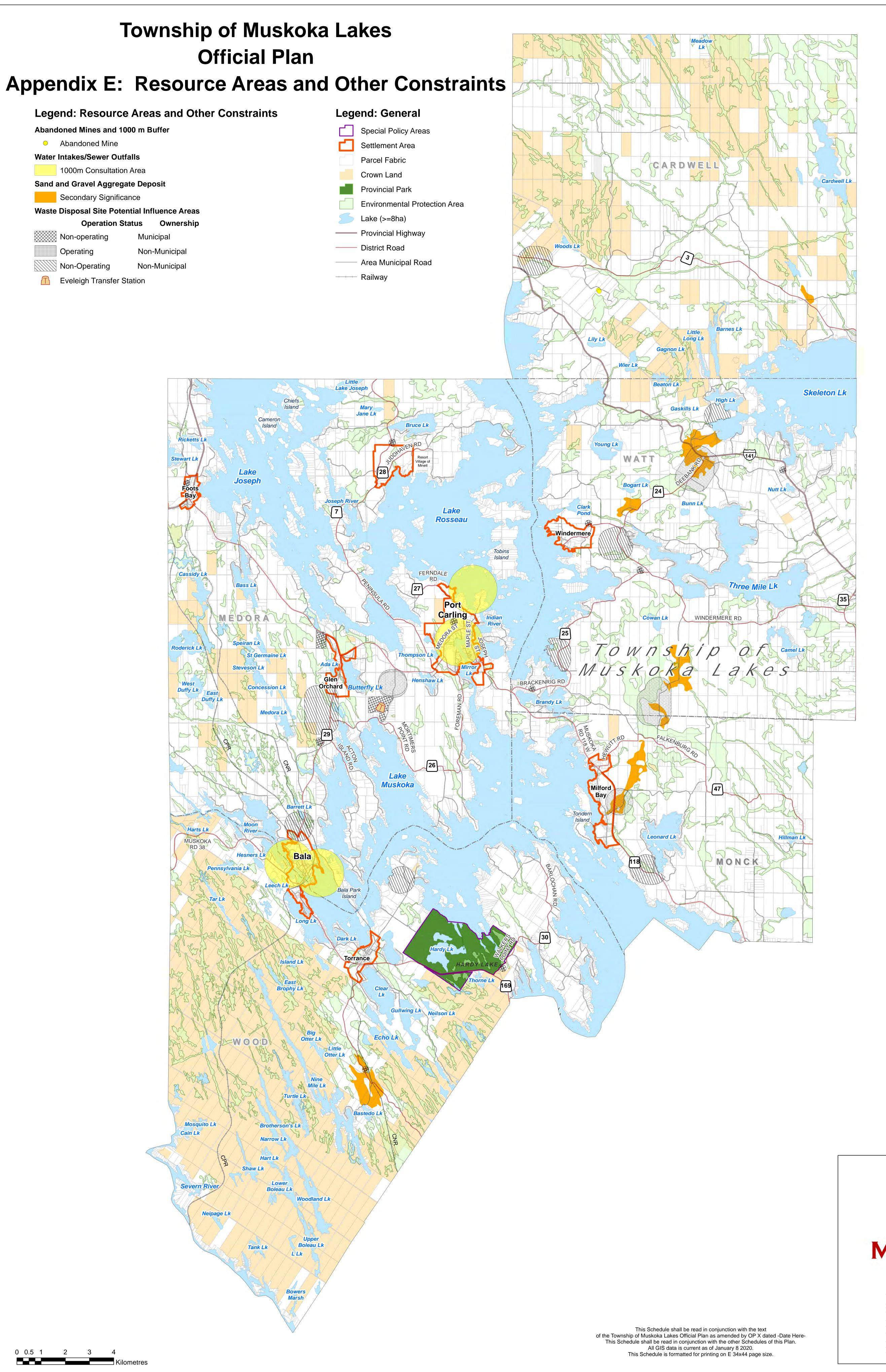
The information contained herein may be erroneous, inaccurate or misleading. The parties compiling and/or disclosing the information make no warranties whatsoever as to the accuracy of any or all of the information contained herein.

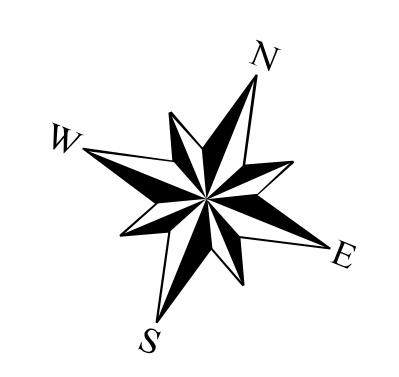
Any party relying on this information does so at their own risk and shall not, under any circumstances, make any claim against anyone on the grounds that the information was erroneous, inaccurate or misleading.

This road network information has been generated or adapted from Ontario Road Network Database, a database built from source data provided by the Municipalities of Ontario to the Government of Ontario under licence.

The Ontario Road Network Database is the property of the Government of Ontario and is used under licence from the Government of Ontario.

This Schedule is formatted for printing on E 34x44 page size.



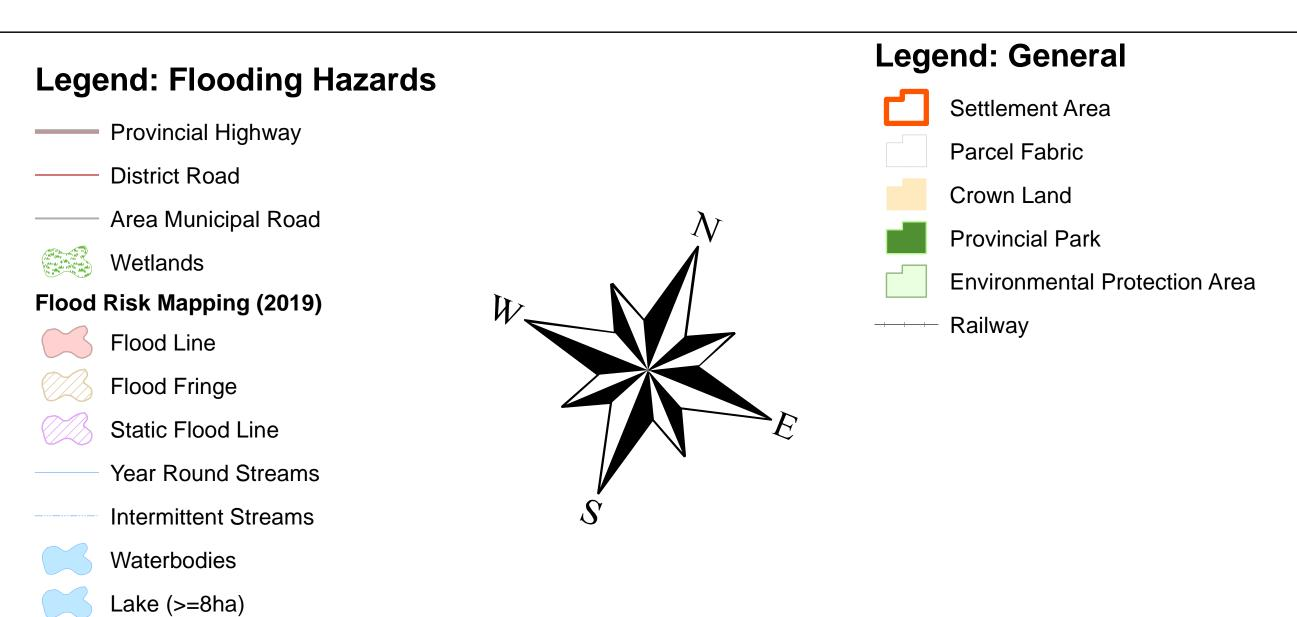





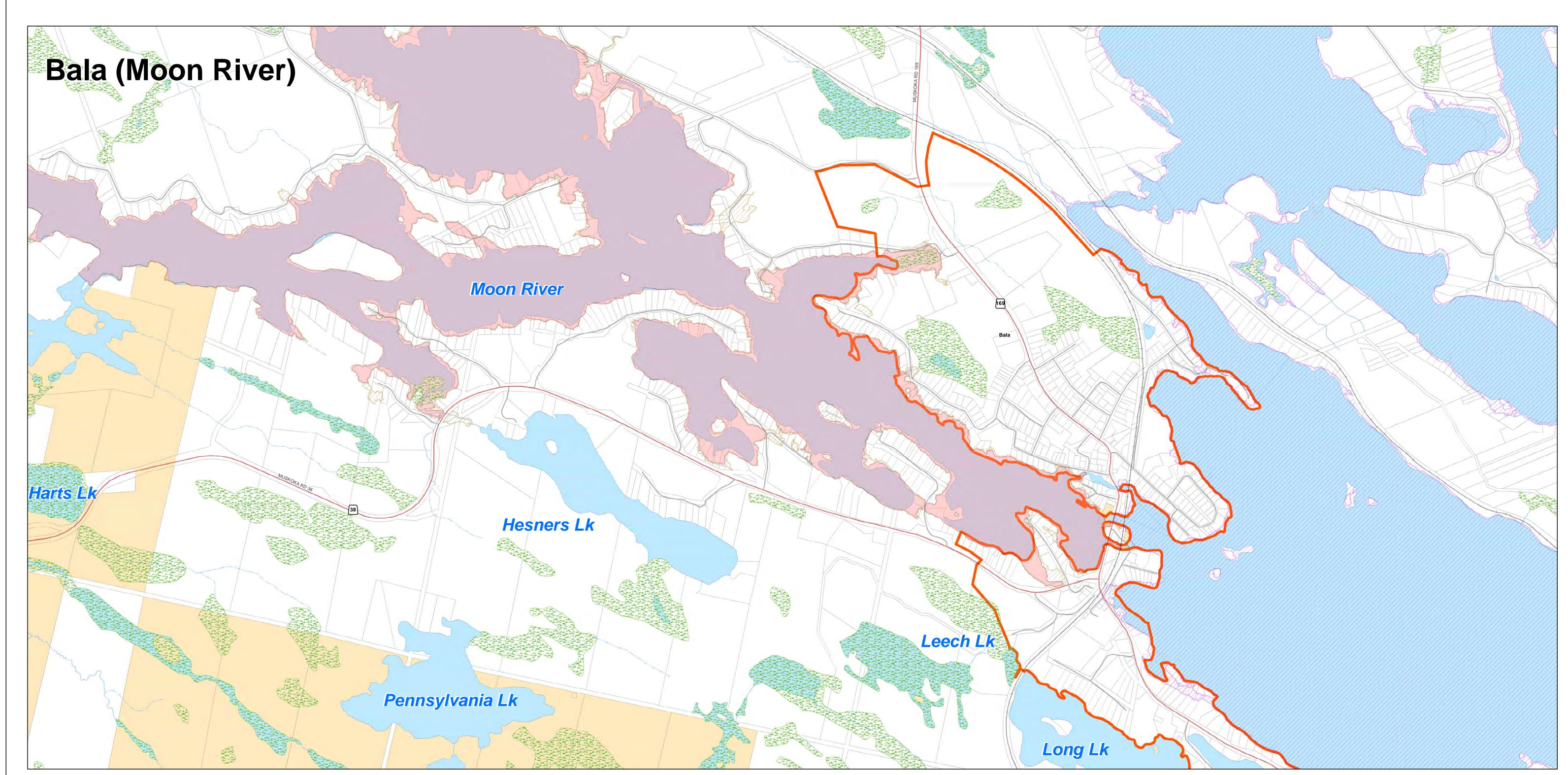
Produced by the District of Muskoka under licence from Ontario Ministry of Natural Resources and Forestry, Copyright © Queens Printer 2021. Includes material © 2021 of the Queen's Printer for Ontario. All rights reserved. The information contained herein may be erroneous, inaccurate or misleading. The parties compiling and/or disclosing the information make no warranties whatsoever as to the accuracy of any or all of the information contained herein. Any party relying on this information does so at their own risk and shall not, under any circumstances, make any claim against anyone on the grounds that the information was erroneous, inaccurate or misleading. This road network information has been generated or adapted from Ontario Road Network Database, a database built from source data provided by the Municipalities

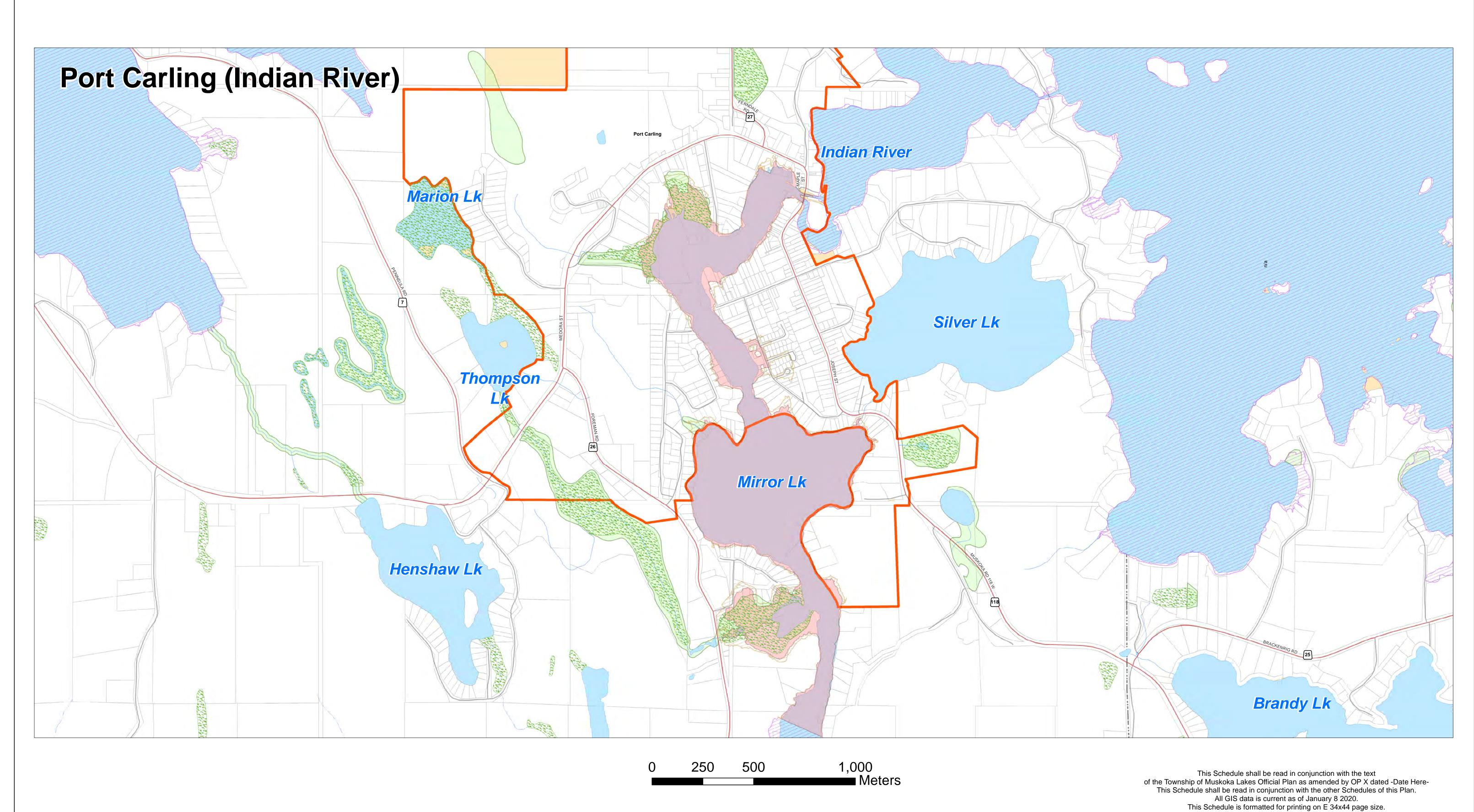
of Ontario to the Government of Ontario under licence. The Ontario Road Network Database is the property of the Government of Ontario and is used under licence from the Government of Ontario.

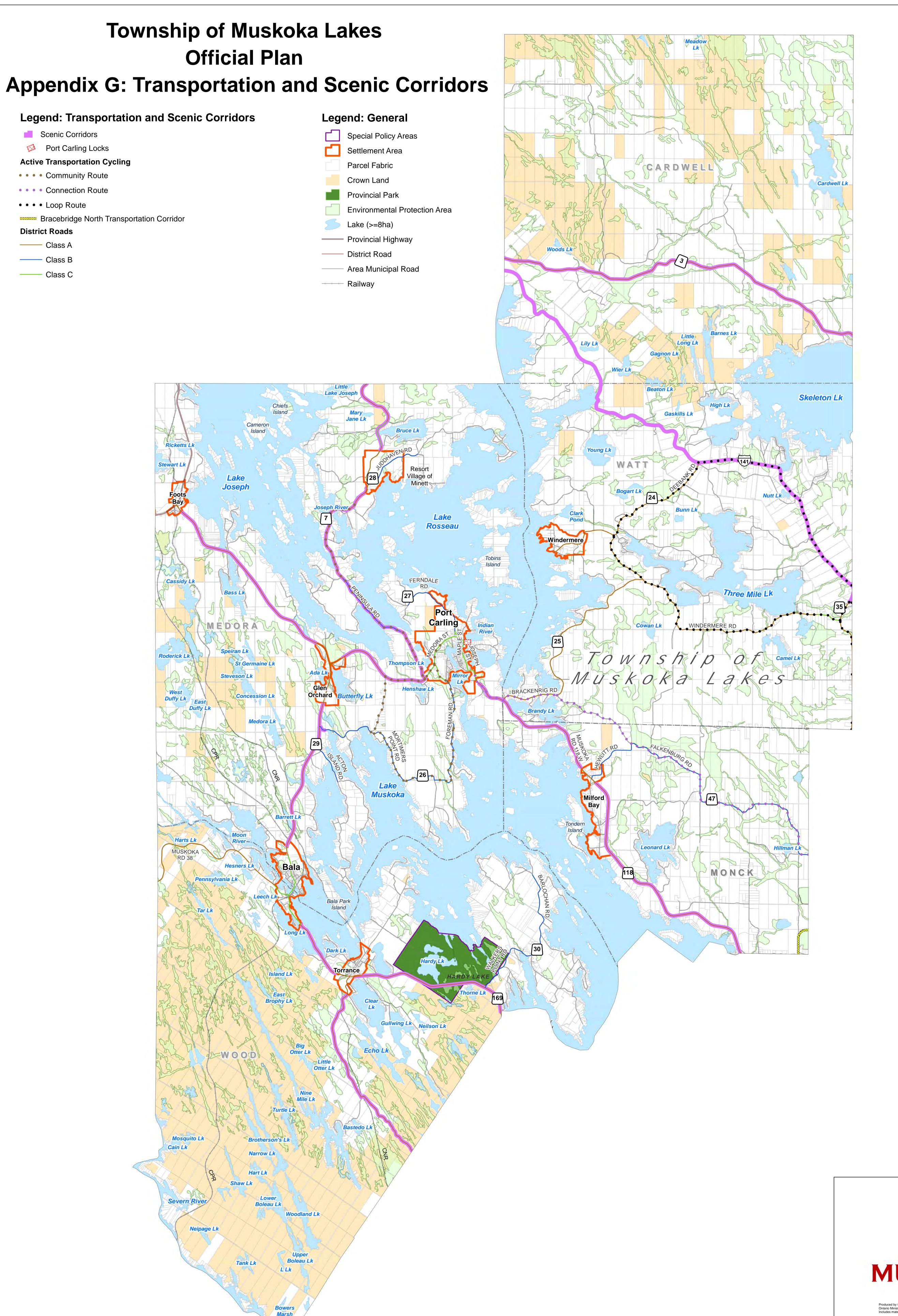


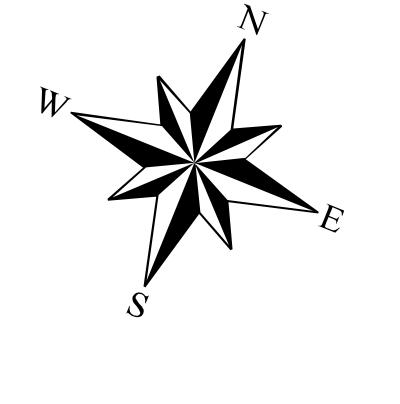














Produced by the District of Muskoka under licence from Ontario Ministry of Natural Resources and Forestry, Copyright © Queens Printer 2021. Includes material © 2021 of the Queen's Printer for Ontario. All rights reserved.

The information contained herein may be erroneous, inaccurate or misleading. The parties compiling and/or disclosing the information make no warranties whatsoever as to the accuracy of any or all of the information contained herein.

Any party relying on this information does so at their own risk and shall not, under any circumstances, make any claim against anyone on the grounds that the information was erroneous, inaccurate or misleading.

This road network information has been generated or adapted from Ontario Road Network Database, a database built from source data provided by the Municipalities of Ontario to the Government of Ontario under licence.

The Ontario Road Network Database is the property of the Government of Ontario and is used under licence from the Government of Ontario.


This Schedule shall be read in conjunction with the text

of the Township of Muskoka Lakes Official Plan as amended by OP X dated -Date Here-

This Schedule shall be read in conjunction with the other Schedules of this Plan.

All GIS data is current as of January 8 2020. This Schedule is formatted for printing on E 34x44 page size.

## Township of Muskoka Lakes Official Plan Appendix H: Archeological Potential Legend: Archeological Potential Legend: General **Areas of Archaelogical Potential** Special Policy Areas High to Very High Settlement Area Moderate to High Parcel Fabric CARDWELL Crown Land Provincial Park **Environmental Protection Area** Lake (>=8ha) Provincial Highway **District Road** Area Municipal Road Railway Skeleton Lk Gaskills Lk Lake Joseph Rosseau Three Mile Lk MEDORAW WINDERMERE RD TOWNShip of Camel Lk Glen Orchard BRACKENRIG RD Medora Lk MUSKOKA RD 38 MONCK Torrance Echo Lk WOOD Woodland Lk Boleau Lk LLK





Produced by the District of Muskoka under licence from Ontario Ministry of Natural Resources and Forestry, Copyright © Queens Printer 2021. Includes material © 2021 of the Queen's Printer for Ontario. All rights reserved.

The information contained herein may be erroneous, inaccurate or misleading. The parties compiling and/or disclosing the information make no warranties whatsoever as to the accuracy of any or all of the information contained herein.

Any party relying on this information does so at their own risk and shall not, under any circumstances, make any claim against anyone on the grounds that the information was erroneous, inaccurate or misleading.

This road network information has been generated or adapted from Ontario Road Network Database, a database built from source data provided by the Municipalities of Ontario to the Government of Ontario under licence.

and is used under licence from the Government of Ontario.

This Schedule shall be read in conjunction with the text

of the Township of Muskoka Lakes Official Plan as amended by OP X dated -Date Here-This Schedule shall be read in conjunction with the other Schedules of this Plan.

All GIS data is current as of January 8 2020.

This Schedule is formatted for printing on E 34x44 page size.